Data for adaptation at different spatial and temporal scales

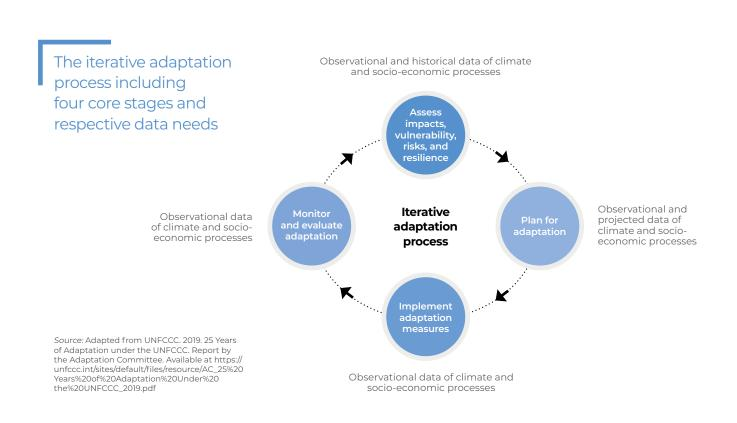
Technical paper by the Adaptation Committee

The demand for data for adaptation is growing in response to different political and practical needs. Through the Paris Agreement, Parties to the UNFCCC have called for a strengthening of global cooperation to ensure that adaptation action is based on and guided by the best available science. At national and associated sub-national scales, adaptation, following the process of formulating and implementing national adaptation plans (NAPs) or other plans and strategies, has entered the planning and implementation stage. This requires increasingly diversified and specialized data and related data products. The objective of the paper is to provide an overview of the categories of data that are required for effective adaptation, the forms in which these data are currently provided at different scales, remaining gaps and challenges and opportunities to enhance the provision and use of such data.



United Nations Climate Change

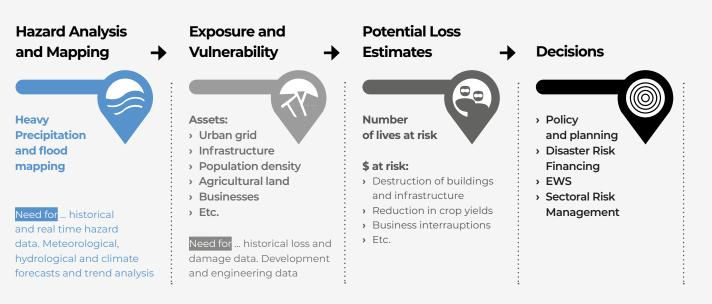






Observational data supports all stages of the adaptation process. It includes observations of the atmosphere, land and ocean as well as of socio-economic processes. Projected data is mainly required during the planning stage and is provided in the form of forecasts, predictions, and projections, which meet the needs for short-, medium-, and long-term planning, respectively. Historical data complements recent observations and outlooks to form the basis of understanding climate processes and their impacts at all scales from the past into the future.

Example of hazard and vulnerability analyses related to flood risk and according data requirements for adaptation decision-making, as facilitated by the Global Framework for Climate Services

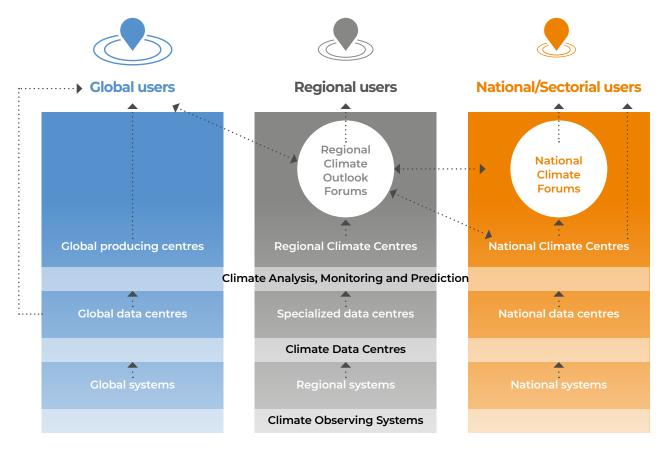


Source: WMO. Climate Services for Supporting Climate Change Adaptation. Supplement to the Technical Guidelines for the NAP Process. Available at https://www4. unfccc.int/sites/NAPC/Documents/20NAP/Supplements/WMO_climate%20change%20services%20for%20climate%20change%20adaptation.pdf

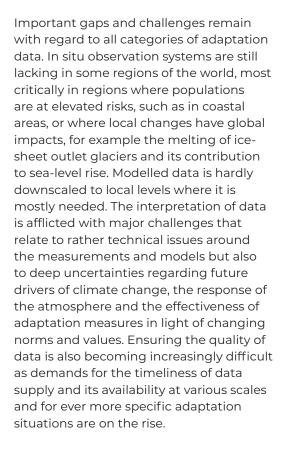


Actors at different spatial scales contribute to the global provision of observational, historical and projected climate and socio-economic data. National Meteorological and Hydrological Services (NMHSs) play a central role in this regard and closely cooperate with international and regional data centres. The provision of climate data, in particular, guided by the vision of global sharing and open access, is facilitated through international coordination, the setting of quality standards and capacity building while socio-economic data is provided by a multitude of sources without global coordination under the climate regime. In most cases data is further processed into a variety of data products that meet different user needs across spatial and temporal scales and can also assist in closing gaps in observational coverage. Local-level stakeholders play an increasingly important role in complementing or validating top-down generated products with local knowledge and experience.

Data and information exchange as part of the Climate Service Information System (CSIS) of the Global Framework for Climate Services




Source: Presentation by the WMO on the CSIS available at https://gfcs.wmo.int//sites/default/files/Rupa%20Kumar%20Kolli%20CSIS.pdf



However, there are also important opportunities to further enhance data provision and use.

- Provision could be increased by focusing on three aspects: (i) exploiting the big data that is yet to be produced by space-based observations and through innovative solutions like machine learning and cloud and edge computing; (ii) further ensuring open access to all existing data, including through the rescue of historical data and the lifting of restrictive data policies; and (iii) closing remaining data gaps through long-term funding of in situ observational systems and innovative ways of providing interdisciplinary data and information for local adaptation decision-making.
- Capacity development of both providers and users of data in countries where it is needed would enhance both the provision and uptake of data. This should include the improvement of infrastructure as well as the training of personnel regarding the generation and interpretation of high-quality data that is relevant to local contexts.
- An indispensable aspect of encouraging data use is the provision of guidance in dealing with uncertainty that is an intrinsic part of data and its interpretation. There are various approaches and methods that can help in managing uncertainty, ranging from iterative risk management and participatory approaches to multicriteria analysis and robust decisionmaking. The provision of climate services can be one way of supporting the application of these tools.
- Climate services is a concept that is intended to build a bridge between scientifically generated data supply and the demand of end users for information that supports adaptation decision-making. For this to achieve, data providers, service providers and end users closely interact. It is still a young field with mostly uncoordinated actors and activities but bears great potential once fully developed.





socio-economic data are essential at all stages of the adaptation process and a great amount of data already exists or is underway in the form of big data. The global task is to make the information from this data available in a form and at scales that supports adaptation decisionmaking at all levels and in all regions of the world. Meanwhile, uncertainties will remain an inherent part of using data for decision-making and will need to be managed, not tried to overcome.



United Nations Climate Change